assistance. the call button for bress and hold sbeak, simply letters. If you cannot Braille and raised Instructions are in train operator. emergency to the only to report an Use the intercom center of the car. intercoms in the have additional 7000 series cars the 6000 and ends of the car; intercoms at both All rail cars have

doors will open. side of the car the advise you on which the next station and in some cars name Display signs

next station. advise you of the announcements doors. Audio center train are next to the Priority seats



Metro is a convenient, accessible and safe

way for people with disabilities and senior

Learn about accessibility features and

how to qualify for reduced fares in this

Sign up for free one-on-one or group

familiarization with and hands-on training

Metrobus Operators and Metrorail Station

providing Metro services to individuals with

Managers and Train Operators receive

operate vehicles and equipment when

sensitivity training and are trained to

Free system orientations

orientation sessions which offer

To schedule a session, customers

may contact the Office of Eligibility

on Metrobus and Metrorail.

Certification and Outreach:

traveltraining@wmata.com


ADA customer service

202-962-2703 or


disabilities.

citizens to get around.

brochure.



qooks oben and siert you when car above the doors and a flashing light announcements Chimes, audio mobility devices. wheelchairs or other for people who use to make it easier the car and platform the space between



They also display bus locations. outages and shuttle platform list elevator mezzanine and alduz ou escu Large electronic





All buses are



accessible. Low floor ramp buses make it easy for you to get on and off the bus. Please tell the driver if you need to use the ramp to get on or off the bus



The wheelchair securement area is near the front of the bus. Wheelchairs and mobility devices are secured by tie downs. There is a lap belt for safety.



Priority seats are located behind the driver. If you need priority seating, it's okay to ask.



Digital signs and audio systems announce stops, ntersections and transfer points on most Metrobuses.


Reduced Fare SmarTrip®, \$10 for first replacement and \$25 for subsequent replacement. The cards are tree. No tare is preloaded onto the card. There is a tee to replace a lost How much does a Metro Disability ID/SmarTrip® card cost?

Service Center at 1-888-762-7874. locations. For participating retail locations, contact the SmarTrip® Regional Customer Senior SmarTrip® cards can be purchased at all Metro sales offices and some retail Senior citizens, age 65 and older, can purchase a Senior SmarTrip® card for \$2.00. How do I get reduced fares as a senior citizen?

> are deaf or hard of customers who is arriving to assist edge when a train flash on the platform

the change. Lights cane or foot to detect vision may use their blind or have low Customers who are are near the edge. alert you that you bumpy domes to of alooms mort Platform tiles change inside the faregates. targets located include SmarTrip®

hearing.

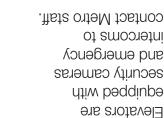














to the other level. automatically travel only serve two levels Most elevators that travel. the direction it will

on farecard

rower panels

elevator's level and announce the and audio messages In-elevator chimes contact Metro staff. of smooneto and emergency



.noisiv wol hiw to help customers the edge of the step yellow stripe defines On escalators, the

Who is eligible for Metro's reduced fare programs?

Answers to frequently asked questions

.65. For an application, please call 202-962-2700 (RELAY/TTY 202-962-2033).

How do I get a Metro Reduced Fare SmarTrip® ID for the reduced fares?


disability, or valid Medicare card and photo ID for Medicare eligible customers UNDER age greater, VA disability disability rating award letter showing a least a 60% service connected


on the application and return it to Metro. Provide audiogram if hearing loss is 70db or

Complete an application with certification by one of the health care professionals listed

provider), senior citizens age 65 and older and Medicare eligible customers UNDER the

People under the age of 65 with disabilities (which are medically certified by a health care











Answers to frequently asked questions

KUOCK.

the button and

Braille and raised

Instructions are in

to call the station

Use the intercom

with a white stripe or

platform are marked

the nearest elevator.

symbol direct you to

the station and street

platform wall name

Large signs on the

exits, and the 🕏

intercoms at each

Fwergency

the word HELP.

emergency.

wanager in an

speak, simply press

letters. If you cannot

If I am Medicare eligible AND under the age of 65 may I use my Medicare card to get the discount fare?

Yes. Present your Medicare card and valid ID to the bus operator or when buying fare at a sales location.

How do I get the reduced fare?

On Metrobus—Use your Metro Reduced Fare SmarTrip® ID or Senior SmarTrip® card.

If you pay with cash, show your valid Medicare card and a valid photo ID card (proof of age 65 or older) to the driver.

On Metrorail—Use your Metro Reduced Fare Smartrip® ID or Senior Smartrip® card. Onehalf the regular fare will be deducted when you exit.

Is my Metro Reduced Fare SmarTrip® ID or Senior SmarTrip® card for reduced fares accepted on other local buses or rail service?

Yes. ART, CUE, Fairfax Connector, Ride On, TheBus, AmTrak and MARC accept it.

Where may I buy a card?

Senior SmarTrip® cards can be purchased at all Metro sales offices, transit stores and select public libraries in Montgomery and Prince George's counties. See wmata.com for locations.

To find out if you're eligible for a Metro Reduced Fare SmarTrip® ID and how to purchase one, call 202-962-2700 or email traveltraining@wmata.com.

Helpful phone numbers

Customer Information
Customer Relations
Elevator Status and
Service Disruptions
MetroReady Travel Training 202-962-2703
Metro Reduced
Fare Program
RELAY/TTY 202-962-2033
Elevator Outage/
Shuttle Service
Office of

RELAY/TTY 202-962-2033

Metro's free travel training helped me get to my job.



The training is free. The benefits are life-changing.

If you know a senior citizen or someone with a disability who doesn't use Metrobus or Metrorail because they don't know how, let us show them. For more information about Metro's free travel training, Contact the Office of Eligibility Certification and Outreach at 202-962-2703.



Tips for Riding Metro for People with Disabilities and Senior Citizens





Elevators at Metro stations



To check the status of an elevator at a specific station before traveling, call 202-962-1212. You can map your trip online using The Metro Trip Planner and plot an alternative route in case an elevator is out of service. If the elevator is not working, you may call 202-962-1825 (TTY 202-962-2033) to arrange for shuttle service.

You may sign up for the ELstat that alerts you in advance about elevator outages and service disruptions so you may make alternate arrangements. ELstat alerts subscribers by e-mail, cell

phone text message, pager or personal digital assistant. Register online at wmata.com under Rider Tools.

Options if an elevator is out of service

- 1. Please let the station manager or a Metro employee know if you need assistance or would like to arrange for shuttle bus service.
- 2. If you are at a station with a split platform, you may ride to the nearest station with a center platform. Then return to your destination station but from the opposite direction to access the working elevator.
- 3. If you are downtown where stations are closer together, you may locate the next closest station to your destination with a working elevator. Then you may ride to that station and exit.

Locations of street level elevators at Metrorail stations

Station	Elevator location
Addison Road	Central Ave., east of Addison Rd.
Anacostia	Shannon Pl. between Martin Luther King & Firth Sterling Aves. SE; North of Howard Rd. & Anacostia Frwy.
Archives	North of Pennsylvania Ave, west of 7th St. NW
Arlington Cemetery	North side of Memorial Dr.
Ballston-MU	SW & NW corners of Fairfax Dr. & N. Stuart St.
Benning Road	North of E. Capitol St.
Bethesda	West side of Wisconsin Ave. at Montgomery Ln.
Braddock Road	North side of Braddock Rd. at West St.
Branch Ave	East of Branch Ave at Auth & Old Soper Rds.
Brookland-CUA	Michigan Ave. & Bunker Hill Rd. NE
Capitol Heights	SE corner E. Capitol St. & Southern Ave.
Capitol South	NW corner of First & D Sts. SE
Cheverly	Columbia Park Rd., south of Rt. 50
Clarendon	Between Clarendon & Wilson Blvds. at N. Highland St.
Cleveland Park	East side of Connecticut Ave. NW north of Ordway St.
College Park-U of Md	East & west sides of Calvert Rd. between Rt. 1 & Kenilworth Ave.
Columbia Heights	West side of 14th St. NW at Irving St.
Congress Heights	North & south sides of Alabama Ave. SE at 13th St.
Court House	
Crystal City	North side of 18th St. between Clark Pl. & Jefferson-Davis Hwy.
Deanwood	North side of Minnesota Ave. NE between Nash & 48th Sts.
Dunn Loring	Median of I-66 at Gallows Rd.
Dupont Circle	SW corner of Connecticut Ave. & Q St. NW
Eastern Market	SE corner of Pennsylvania Ave. & 7th St. SE
East Falls Church	Median of I-66 at N. Sycamore St.
Eisenhower Ave	Eisenhower Ave. at Stovall St.
Farragut North	East side of Connecticut Ave. between K & L Sts. NW
Farragut West	NW corner of 18th & I Sts. NW
Federal Center SW	SW corner of 3rd & D Sts. SW
Federal Triangle	West side of 12th St. NW between









No Dangerous or Flammable Items



Station	Elevator location
	Pennsylvania & Constitution Aves. NW
Foggy Bottom-GWU	On I St. between 23rd & 24th Sts. NW
Forest Glen	Georgia Ave. at Forest Glen Rd.
Fort Totten	Galloway St. NE, east of S. Dakota Ave.
Franconia-Springfield	Franconia-Springfield Pkwy. at Frontier Dr.
Friendship Heights	East side of Wisconsin Ave. at Western Ave. SW corner of Wisconsin Ave. at Jenifer St.
Gallery Place	NE side of 7th St. NW, between F & G Sts.
Georgia Ave-Petworth	East & west sides of Georgia Ave. NW at New Hampshire Ave.
Glenmont	Georgia Ave. at Glenallen Ave.
Greenbelt	Cherrywood Ln. at CSX/MARC RR
Greensboro	Leesburg Pike & SAIC Dr.
Grosvenor-Strathmore	East side of Rockville Pk. between Montrose Ave. & Tuckerman Ln.
Huntington	N. Kings Hwy, north of Fort Dr.
Judiciary Sq	South side of F St. NW between 4th & 5th Sts.
King St-Old Town	King St. & Cameron St, east of Commonwealth Ave.
	and King St, west of Commonwealth Ave.
Landover	West side of Pennsy Dr., north of Landover Rd.
Largo Town Center	Harry S. Truman Dr. & Largo Dr.
L'Enfant Plaza	SW corner DOT courtyard, D St. SW between 6th & 7th Sts.
McLean	Dolley Madison Blvd. between Old Meadow Rd. & Colshire Dr.
McPherson Sq	SW corner 14th & Eye Sts. NW
Medical Center	SW corner Rockville Pk. & South Dr.
Metro Center	East side of 12th St. between G & H Sts. NW
Minnesota Ave	Minnesota Ave. NE, north of Grant St.

Mit. Vermon Sq. Navy. Yard-Ballpark Navy. Yard-Ballpark NW corner of M. St. SE at New Jersey Ave. Naylor Road Suitland Pkwy, at Naylor Rd. West of Garden City Dr., north of John Hanson Hwy. NoMa-Gallaudet U Pentagon Pentagon Metro Transit Center Pentagon City NE corner of S Hayes St. & 12th St. S Potomac Ave NE corner 14th St. & Potomac Ave. north of Pennsylvania Ave. SE Prince George's Plaza South side of East-West Hwy. west of Belcrest Rd. Bhode Island Ave South side of Hungerford Dr. (Rt. 355) & Rockville Pike Ronald Reagan Washington National Airport Opposite main terminal w/connecting walkway East side of N. Moore St. between Wilson Blvd. & 19th St. Shady Grove Rt. 355, north of Redland Rd. Shaw-Howard U NE corner of 7th & S. Sts. NW Southern Ave Southern Ave Southern Ave. Southern Ave Southern Ave. Southern	Station	Elevator location
Navy Yard-Ballpark Naylor Road Suitland Pkwy, at Naylor Rd. New Carroliton West of Garden City Dr., north of John Hanson Hwy. Plorida Ave. & 2nd St. NE; M & 2nd Sts. NE Metro Transit Center Pentagon Metro Transit Center Pentagon City NE corner of S Hayes St. & 12th St. & Potomac Ave. north of Pennsylvania Ave. SE Prince George's Plaza South side of Bnode Island Ave, west of Belcrest Rd. Rhode Island Ave South side of Hnode Island Ave, west of 8th St. NE Rockville East side of Hungerford Dr. (Rt. 355) & Rockville Pike Ronald Reagan Washington National Airport Opposite main terminal w/connecting walkway East side of N. Moore St. between Wilson Blvd. & 19th St. Shady Grove Rt. 355, north of Redland Rd. Shaw-Howard U NE corner of 7th & S Sts. NW Silver Spring South side of Gloeville Rd. between East-West Hwy. & Second Ave. Smithsonian NW corner of 12th St. & Independence Ave. NW Southern Ave Stadium-Armory East side of Wisconsin Ave. NW, north of Albernar's St. Spring Hill Leesburg Pike between Spring Hill Rd. & Tyco Blvd. Suitland Suitland Suitland Pkwy. west of Silver Hill Rd. Takoma Cedar St. at Carroll Ave. Cedar St. at Carroll Ave. Tenleytown-AU East side of Wisconsin Ave. NW, north of Albernar's St. Twinbrook Halpine Rd. & Twinbrook Pkwy. Chain Bridge Rd. & Tysons Blvd. U Street SE corner of 13th & U Sts. NW Union Station Median of I-66 at Leesburg Pk. West side of Connecticut Ave., south of Veazey St. NW West Hyatsville West Felis Church Median of I-66 at Leesburg Pk. West side of Gockville Pk. at Marinelli Rd. West Felis Church Median of I-66 at Leesburg Pk. West side of Rockville Pk. at Marinelli Rd. Wheele-Reston East Welle-Reston East	Morgan Boulevard	Garrett A. Morgan Blvd. & Fieldstone Way
Naylor Road Suitland Pkwy. at Naylor Rd. New Carrollton West of Garden City Dr., north of John Hanson Hwy. Pentagon Metro Transit Center Pentagon City NE corner of S Hayes St. 8.12th St. S Potomac Ave NE corner 14th St. & Potomac Ave. Net St. West Hwy. west of Belcrest Rd. South side of Rhode Island Ave. Selver Mailoral Ave. Selver Mailoral Ave. Selver Mailoral Ave. Selver Mailoral Ave. Net corner of The Net St. Net Netween Wilson Bivd. \$\frac{1}{2}\$ 19th St. Shady Grove Shaw-Howard U Net corner of 7th & S Sts. NW. Soluthern Ave. Southern	Mt. Vernon Sq	SW corner 7th & M Sts. NW
New Carrollton West of Garden City Dr., north of John Hanson Hwy. NoMa-Gallaudet U Florida Ave. & 2nd St. NE; M & 2nd Sts. NE Pentagon Metro Transit Center NE corner of S Hayes St. & 12th St. S. Potomac Ave NE corner 14th St. & Potomac Ave. north of Pennsylvania Ave. SE Prince George's Plaza South side of East-West Hwy. west of Belcrest Rd. Rockville East side of Hungerford Dr. (Rt. 355) & Rockville Pike Ronald Reagan Washington National Airport Opposite main terminal w/connecting walkway East side of N. Moore St. between Wilson Blvd. & 19th St. Shady Grove Rt. 355, north of Redland Rd. NE corner of 7th & S Sts. NW Silver Spring South side of Colesville Rd. between East-West Hwy. & Second Ave. NW corner of 12th St. & Independence Ave. NW Southern Ave. Southern Ave., southwest of 23rd Pkwy. Stadium-Armory East side of 19th St. SE between C. & Burke Sts. Spring Hill Leesburg Pike between Spring Hill Rd. & Tyco Blvd. Suitland	Navy Yard-Ballpark	NW corner of M St. SE at New Jersey Ave.
NoMa-Gallaudet U Florida Ave. & 2nd St. NE; M & 2nd Sts. NE Pentagon Metro Transit Center Pentagon City NE corner of S Hayes St. & 12th St. S. Potomac Ave NE corner of S Hayes St. & 12th St. S. Potomac Ave NE corner 14th St. & Potomac Ave. north of Pennsylvania Ave. SE Prince George's Plaza South side of East-West Hwy. west of Belcrest Rd. Rhode Island Ave South side of East-West Hwy. west of 8th St. NE Rockville East side of Hungerford Dr. (Rt. 355) & Rockville Pike Ronald Reagan Washington National Airport Opposite main terminal w/connecting walkway Rosslyn East side of N. Moore St. between Wilson Blvd. & 19th St. Shady Grove Rt. 355, north of Redland Rd. Shaw-Howard U NE corner of 7th & S Sts. NW Silver Spring South side of Colesville Rd. between East-West Hwy. & Second Ave. Smithsonian NW corner of 12th St. & Independence Ave. NW Southern Ave Southern Ave, southwest of 23rd Pkwy. Stadium-Armory East side of 19th St. SE between C & Burke Sts. Spring Hill Leesburg Pike between Spring Hill Rd. & Tyco Blvd. Suitland Suitland Pkwy. west of Silver Hill Rd. Takoma Cedar St. at Carroll Ave. Tenleytown-AU East side of Wisconsin Ave. NW, north of Albemarle St. Twinbrook Halpine Rd. & Twinbrook Pkwy. Tysons Corner Chain Bridge Rd. & Tysons Blvd. U Street SE corner of 13th & U Sts. NW Union Station Entrance to Amtrak, east side of First. St. NE SVan Dom St. & Eisenhower Ave. West side of Connecticut Ave., south of Veazey St. NW Welenna Median of I-66 at Leesburg Pk. West Falls Church Median of I-66 at Leesburg Pk. West Hyattsville West side of Ager Rd., north of Queens Chapel Rd. Wheaton Georgia Ave. at Reedie Dr. White Flint East side of Rockville Pk. at Marinelli Rd.	Naylor Road	Suitland Pkwy. at Naylor Rd.
Pentagon Metro Transit Center Pentagon City NE corner of S Hayes St. & 12th St. S Potomac Ave NE corner 14th St. & Potomac Ave. north of Pennsylvania Ave. SE Prince George's Plaza South side of East-West Hwy. west of Belcrest Rd. Rhode Island Ave. west of 8th St. NE Rockville East side of Hungerford Dr. (Rt. 355) & Rockville Plike Ronald Reagan Washington National Airport Opposite main terminal w/connecting walkway Rosslyn East side of N. Moore St. between Wilson Blvd. & 19th St. Shady Grove Rt. 355, north of Redland Rd. Shaw-Howard U NE corner of 7th & S Sts. NW Silver Spring South side of Colesville Rd. between East-West Hwy. & Second Ave. Smithsonian NW corner of 12th St. & Independence Ave. NW Southern Ave. southwest of 23rd Pkwy. Stadium-Armory East side of 19th St. SE between C & Burke Sts. Spring Hill Leesburg Pike between Spring Hill Rd. & Tyco Blvd. Suitland Suitland Pkwy. west of Silver Hill Rd. Takoma Cedar St. at Carroll Ave. Tenleytown-AU East side of Wisconsin Ave. NW, north of Albemarle St. Twinbrook Halpine Rd. & Twinbrook Pkwy. U Street SE corner of 13th & U Sts. NW U Street Set Second Contain Bridge Rd. & Tysons Blvd. U Street SE corner of 13th & U Sts. NW U Street Se corner of 13th & U Sts. NW U Street Se corner of 13th & U Sts. NW U Street SE corner of 13th & U Sts. NW U Street Se corner of 13th & U Sts. NW U Street Se corner of 13th & U Sts. NW U Street Se corner of 13th & U Sts. NW U Street Se corner of 13th & U Sts. NW U Street Se corner of 13th & U Sts. NW U Street Se corner of 13th & U Sts. NW U Street Se corner of 13th & U Sts. NW U Street Se corner of 13th & U Sts. NW U Street Se corner of 13th & U Sts. NW U Street Se corner of 13th & U Sts. NW U Street Se corner of 13th & U Sts. NW U Street Se corner of 13th & U Sts. NW U Street Se corner of 13th & U Sts. NW U Street Se corner of 13th & U Sts. NW U Street Se corner of 13th & U Sts. NW U Street Se corner of 13th & U Sts. NW U Street Se corner of 13th & U Sts. NW U Street Se corner of 13th & U Sts. NW U Street Se Se Souch Se Souch Se S	New Carrollton	West of Garden City Dr., north of John Hanson Hwy.
Pentagon City NE corner of S Hayes St. & 12th St. S Potomac Ave NE corner 14th St. & Potomac Ave. north of Pennsylvania Ave. SE Prince George's Plaza South side of East-West Hwy. west of Belcrest Rd. Rhode Island Ave. South side of Honde Island Ave., west of 8th St. NE East side of Hungerford Dr. (Rt. 355) & Rockville Pike Ronald Reagan Washington National Airport Opposite main terminal w/connecting walkway Rosslyn East side of N. Moore St. between Wilson Bivd. & 19th St. Shady Grove Rt. 355, north of Redland Rd. Shaw-Howard U NE corner of 7th & S Sts. NW Silver Spring South side of Colesville Rd. between East-West Hwy. & Second Ave. NW corner of 12th St. & Independence Ave. NW Southern Ave Southern Ave, southwest of 23rd Pkwy. Stadium-Armory East side of 19th St. SE between C & Burke Sts. Spring Hill Leesburg Pike between Spring Hill Rd. & Tyco Blvd. Suitland Suitland Pkwy. west of Silver Hill Rd. Cedar St. at Carroll Ave. Tenleytown-AU East side of Wisconsin Ave. NW, north of Albemarle St. Twinbrook Halpine Rd. & Twinbrook Pkwy. Chain Bridge Rd. & Tysons Blvd. U Street SE corner of 13th & U Sts. NW Union Station Entrance to Amtrak, east side of First St. NE Van Dorn St Van Dorn St Van Dorn St Ven Dorn St Ven Dorn St Ven Dorn St Virginia Sq-GMU Median of I-66 at Leesburg Pk. West Hyattsville West side of Ager Rd., north of Queens Chapel Rd. Wheaton Georgia Ave. at Reedie Dr. White Flint Weet Si side of Rockville Pk. at Marinelli Rd. Welelan on I-66 at Leesburg Pk. West Hyattsville West side of Ager Rd., north of Queens Chapel Rd. Wheaton Georgia Ave. at Reedie Dr. White Flint Welelan on I-66 at Leesburg Pk. West Hyattsville West side of Ager Rd., north of Queens Chapel Rd. Wheaton Georgia Ave. at Reedie Dr.	NoMa-Gallaudet U	Florida Ave. & 2nd St. NE; M & 2nd Sts. NE
Rotomac Ave NE corner 14th St. & Potomac Ave. South side of East-West Hwy. west of Belcrest Rd. Rhode Island Ave. South side of Floode Island Ave., west of 8th St. NE Bast side of Hungerford Dr. (Rt. 355) & Rockville Pike Ronald Reagan Washington National Airport Opposite main terminal w/connecting walkway East side of N. Moore St. between Wilson Blvd. & 19th St. Shady Grove Rt. 355, north of Redland Rd. Shaw-Howard U NE corner of 7th & S Sts. NW Silver Spring Suth side of Colesville Rd. between East-West Hwy. & Second Ave. Smithsonian NW corner of 12th St. & Independence Ave. NW Southern Ave. Southern Ave. Southern Ave., southwest of 23rd Pkwy. Stadium-Armory East side of 19th St. SE between C & Burke Sts. Spring Hill Leesburg Pike between Spring Hill Rd. & Tyco Blvd. Suitland Suitland Pkwy. west of Silver Hill Rd. Cedar St. at Carroll Ave. East side of Wisconsin Ave. NW, north of Albemarle St. Twinbrook Halpine Rd. & Twinbrook Pkwy. Tysons Corner Chain Bridge Rd. & Tysons Blvd. U Street SE corner of 13th & U Sts. NW Union Station Entrance to Amtrak, east side of First St. NE S. Van Dorn St. & Eisenhower Ave. Van Ness-UDC West side of Connecticut Ave., south of Veazey St. NW Wedian of I-66 at Leesburg Pk. Wyignia Sq-GMU West side of Ager Rd., north of Queens Chapel Rd. Wheaton Georgia Ave. at Reedie Dr. White Flint West Side of Rockville Pk. at Marinelli Rd. Wheaton Georgia Ave. at Reedie Dr.	Pentagon	Metro Transit Center
north of Pennsylvania Ave. SE Prince George's Plaza South side of East-West Hwy. west of Belcrest Rd. Rhode Island Ave South side of Rhode Island Ave., west of 8th St. NE Backville East side of Hungerford Dr. (Rt. 355) & Rockville Pike Ronald Reagan Washington National Airport Opposite main terminal w/connecting walkway Rosslyn East side of N. Moore St. between Wilson Blvd. & 19th St. Shady Grove Rt. 355, north of Redland Rd. Shaw-Howard U NE corner of 7th & S Sts. NW Silver Spring South side of Colesville Rd. between East-West Hwy. & Second Ave. NW corner of 12th St. & Independence Ave. NW Southern Ave Southern Ave Southern Ave, southwest of 23rd Pkwy. Stadium-Armory East side of 19th St. SE between C & Burke Sts. Spring Hill Leesburg Pike between Spring Hill Rd. & Tyco Blvd. Suitland Suitland Suitland Pkwy. west of Silver Hill Rd. Cedar St. at Carroll Ave. Tenleytown-AU East side of Wisconsin Ave. NW, north of Albemarle St. Twinbrook Halpine Rd. & Twinbrook Pkwy. Tysons Corner Chain Bridge Rd. & Tysons Blvd. U Street SE corner of 13th & U Sts. NW Union Station Entrance to Amtrak, east side of First. St. NE Van Dorn St S. Van Dorn St. & Eisenhower Ave. West side of Connecticut Ave., south of Veazey St. NW West falls Church Median of I-66 at Leesburg Pk. West Hyattsville West side of Ager Rd., north of Queens Chapel Rd. Wheaton Georgia Ave. at Reedie Dr. White Flint Wheaton East side of Rockville Pk. at Marinelli Rd. Whele-Reston East Neither St. Welle Ave.	Pentagon City	·
Rhode Island Ave Rockville	Potomac Ave	
Rockville East side of Hungerford Dr. (Rt. 355) & Rockville Pike Ronald Reagan Washington National Airport Opposite main terminal w/connecting walkway East side of N. Moore St. between Wilson Blvd. & 19th St. Shady Grove Rt. 355, north of Redland Rd. Shaw-Howard U NE corner of 7th & S Sts. NW Silver Spring South side of Colesville Rd. between East-West Hwy. & Second Ave. Smithsonian NW corner of 12th St. & Independence Ave. NW Southern Ave Southern Ave., southwest of 23rd Pkwy. Stadium-Armory East side of 19th St. SE between C & Burke Sts. Spring Hill Leesburg Pike between Spring Hill Rd. & Tyco Blvd. Suitland Suitland Pkwy. west of Silver Hill Rd. Takoma Cedar St. at Carroll Ave. Tenleytown-AU East side of Wisconsin Ave. NW, north of Albemarle St. Twinbrook Halpine Rd. & Twinbrook Pkwy. Tysons Corner Chain Bridge Rd. & Tysons Blvd. U Street SE corner of 13th & U Sts. NW Union Station Entrance to Amtrak, east side of First St. NE Van Dorn St Van Dorn St Van Dorn St. & Eisenhower Ave. Vest side of Connecticut Ave., south of Veazey St. NW Vienna Median of I-66 at Leesburg Pk. Wyst Falls Church Median of I-66 at Leesburg Pk. West Hyattsville West side of Ager Rd., north of Queens Chapel Rd. Wheaton Georgia Ave. at Reedie Dr. White Flint East side of Rockville Pk. at Marinelli Rd. Wiehle-Reston East	Prince George's Plaza	South side of East-West Hwy. west of Belcrest Rd.
Ronald Reagan Washington National Airport Opposite main terminal w/connecting walkway Rosslyn East side of N. Moore St. between Wilson Blvd. & 19th St. Shady Grove Rt. 355, north of Redland Rd. Shaw-Howard U NE corner of 7th & S Sts. NW Silver Spring South side of Colesville Rd. between East-West Hwy. & Second Ave. NW corner of 12th St. & Independence Ave. NW Southern Ave Southern Ave, southwest of 23rd Pkwy. Stadium-Armory East side of 19th St. SE between C & Burke Sts. Spring Hill Leesburg Pike between Spring Hill Rd. & Tyco Blvd. Suitland Suitland Pkwy. west of Silver Hill Rd. Takoma Cedar St. at Carroll Ave. Tenleytown-AU East side of Wisconsin Ave. NW, north of Albemarle St. Twinbrook Halpine Rd. & Twinbrook Pkwy. Tysons Corner Chain Bridge Rd. & Tysons Blvd. U Street SE corner of 13th & U Sts. NW Union Station Entrance to Amtrak, east side of First. St. NE Van Dorn St S. Van Dorn St. & Eisenhower Ave. West side of Connecticut Ave., south of Veazey St. NW Wienna Median of I-66 at Leesburg Pk. West Falls Church Median of I-66 at Leesburg Pk. West Hyattsville West side of Ager Rd., north of Queens Chapel Rd. Wheaton Georgia Ave. at Reedie Dr. White Flint East side of Rockville Pk. at Marinelli Rd. Whelle-Reston East Route 267 & Wiehle Ave.	Rhode Island Ave	South side of Rhode Island Ave., west of 8th St. NE
National Airport Rosslyn East side of N. Moore St. between Wilson Blvd. & 19th St. Shady Grove Rt. 355, north of Redland Rd. NE corner of 7th & S. Sts. NW Silver Spring South side of Colesville Rd. between East-West Hwy. & Second Ave. Smithsonian NW corner of 12th St. & Independence Ave. NW Southern Ave Southern Ave., southwest of 23rd Pkwy. Stadium-Armory East side of 19th St. SE between C & Burke Sts. Spring Hill Leesburg Pike between Spring Hill Rd. & Tyco Blvd. Suitland Suitland Pkwy. west of Silver Hill Rd. Takoma Cedar St. at Carroll Ave. Tenleytown-AU East side of Wisconsin Ave. NW, north of Albemarle St. Twinbrook Halpine Rd. & Twinbrook Pkwy. U Street SE corner of 13th & U Sts. NW Union Station Entrance to Amtrak, east side of First St. NE S. Van Dorn St. & Eisenhower Ave. Van Ness-UDC West side of Connecticut Ave., south of Veazey St. NW Wienna Vienna Vienna Median of I-66 at Leesburg Pk. West Falls Church Median of	Rockville	• • • • • • • • • • • • • • • • • • • •
& 19th St. Shady Grove Rt. 355, north of Redland Rd. NE corner of 7th & S Sts. NW Silver Spring South side of Colesville Rd. between East-West Hwy. & Second Ave. Smithsonian NW corner of 12th St. & Independence Ave. NW Southern Ave Southern Ave, southwest of 23rd Pkwy. Stadium-Armory East side of 19th St. SE between C & Burke Sts. Leesburg Pike between Spring Hill Rd. & Tyco Blvd. Suitland Suitland Pkwy. west of Silver Hill Rd. Takoma Cedar St. at Carroll Ave. Tenleytown-AU East side of Wisconsin Ave. NW, north of Albemarle St. Twinbrook Halpine Rd. & Twinbrook Pkwy. Tysons Corner Chain Bridge Rd. & Tysons Blvd. U Street SE corner of 13th & U Sts. NW Union Station Entrance to Amtrak, east side of First. St. NE Van Dorn St Van Dorn St Vest side of Connecticut Ave., south of Veazey St. NW Vienna Median of I-66 at Leesburg Pk. Virginia Sq-GMU SW corner of Fairfax Dr. & N. Monroe St. Metals Church Median of I-66 at Leesburg Pk. West Falls Church Median of I-66 at Leesburg Pk. West Palls Church Median of I-66 at Leesburg Pk. West Falls Church Median of I-66 at Leesburg Pk. West Hyattsville West Side of Ager Rd., north of Queens Chapel Rd. Whest Palls Pk. West Falls Church Median of I-66 at Leesburg Pk. West Hyattsville West Side of Rockville Pk. at Marinelli Rd. Whete Flint East side of Rockville Pk. at Marinelli Rd.	Ronald Reagan Washington National Airport	Opposite main terminal w/connecting walkway
Shaw-Howard U NE corner of 7th & S. Sts. NW Silver Spring South side of Colesville Rd. between East-West Hwy. & Second Ave. NW corner of 12th St. & Independence Ave. NW Southern Ave Southern Ave., southwest of 23rd Pkwy. Stadium-Armory East side of 19th St. SE between C & Burke Sts. Spring Hill Leesburg Pike between Spring Hill Rd. & Tyco Blvd. Suitland Suitland Rwy. west of Silver Hill Rd. Cedar St. at Carroll Ave. Tenleytown-AU East side of Wisconsin Ave. NW, north of Albemarle St. Twinbrook Halpine Rd. & Twinbrook Pkwy. Tysons Corner Chain Bridge Rd. & Tysons Blvd. U Street SE corner of 13th & U Sts. NW Union Station Entrance to Amtrak, east side of First. St. NE Van Dorn St S. Van Dorn St. & Eisenhower Ave. Van Ness-UDC West side of Connecticut Ave., south of Veazey St. NW Vienna Median of I-66 at Leesburg Pk. Virginia Sq-GMU SW corner of Fairfax Dr. & N. Monroe St. Median of I-66 at Leesburg Pk. West Falls Church Median of I-66 at Leesburg Pk. West Falls Church Median of I-66 at Leesburg Pk. West Falls Church Median of I-66 at Leesburg Pk. West Falls Church Median of I-66 at Leesburg Pk. West Falls Church Median of I-66 at Leesburg Pk. West Falls Church Median of I-66 at Leesburg Pk. West Falls Church Median of I-66 at Leesburg Pk. West side of Ager Rd., north of Queens Chapel Rd. Georgia Ave. at Reedie Dr. East side of Rockville Pk. at Marinelli Rd. Wheaton East side of Rockville Pk. at Marinelli Rd.	Rosslyn	
South side of Colesville Rd. between East-West Hwy. & Second Ave. Smithsonian NW corner of 12th St. & Independence Ave. NW Southern Ave Southern Ave., southwest of 23rd Pkwy. Stadium-Armory East side of 19th St. SE between C & Burke Sts. Spring Hill Leesburg Pike between Spring Hill Rd. & Tyco Blvd. Suitland Suitland Pkwy. west of Silver Hill Rd. Takoma Cedar St. at Carroll Ave. Tenleytown-AU East side of Wisconsin Ave. NW, north of Albemarle St. Twinbrook Halpine Rd. & Twinbrook Pkwy. Tysons Corner Chain Bridge Rd. & Tysons Blvd. U Street SE corner of 13th & U Sts. NW Union Station Entrance to Amtrak, east side of First. St. NE Van Dorn St S. Van Dorn St. & Eisenhower Ave. Van Ness-UDC West side of Connecticut Ave., south of Veazey St. NW Vienna Median of I-66 at Leesburg Pk. Virginia Sq-GMU SW corner of Fairfax Dr. & N. Monroe St. Waterfront M St. SW at 4th St. West Falls Church Median of I-66 at Leesburg Pk. West Falls Church Median of I-66 at Leesburg Pk. West Falls Church Median of I-66 at Leesburg Pk. West Falls Church Median of I-66 at Leesburg Pk. West Falls Church Median of I-66 at Leesburg Pk. West Falls Church Median of I-66 at Leesburg Pk. West Falls Church Median of I-66 at Leesburg Pk. West Falls Church Median of I-66 at Leesburg Pk. West Falls Church Median of I-66 at Leesburg Pk. West Falls Church Median of I-66 at Leesburg Pk. West Falls Church Median of I-66 at Leesburg Pk. West Falls Church Median of I-66 at Leesburg Pk. West Falls Church Median of I-66 at Leesburg Pk. West Falls Church Median of I-66 at Leesburg Pk. West Falls Church Median of I-66 at Leesburg Pk. West Falls Church Median of I-66 at Leesburg Pk. West Falls Church Median of I-66 at Leesburg Pk. West Falls Church Median of I-66 at Leesburg Pk. West Falls Church Median of I-66 at Leesburg Pk.	Shady Grove	Rt. 355, north of Redland Rd.
East-West Hwy. & Second Ave. Smithsonian NW corner of 12th St. & Independence Ave. NW Southern Ave Southern Ave., southwest of 23rd Pkwy. Stadium-Armory East side of 19th St. SE between C & Burke Sts. Spring Hill Leesburg Pike between Spring Hill Rd. & Tyco Blvd. Suitland Suitland Pkwy. west of Silver Hill Rd. Cedar St. at Carroll Ave. Tenleytown-AU East side of Wisconsin Ave. NW, north of Albemarle St. Twinbrook Halpine Rd. & Twinbrook Pkwy. Tysons Corner Chain Bridge Rd. & Tysons Blvd. U Street U Street SE corner of 13th & U Sts. NW Union Station Entrance to Amtrak, east side of First St. NE Van Dorn St S. Van Dorn St. & Eisenhower Ave. West side of Connecticut Ave., south of Veazey St. NW Vienna Median of I-66 at Leesburg Pk. Virginia Sq-GMU SW corner of Fairfax Dr. & N. Monroe St. M St. SW at 4th St. West Falls Church Median of I-66 at Leesburg Pk. West side of Ager Rd., north of Queens Chapel Rd. Wheaton Georgia Ave. at Reedie Dr. White Flint East side of Rockville Pk. at Marinelli Rd. Wiehle-Reston East Route 267 & Wiehle Ave.	Shaw-Howard U	NE corner of 7th & S Sts. NW
Southern Ave, southwest of 23rd Pkwy. Stadium-Armory East side of 19th St. SE between C & Burke Sts. Spring Hill Leesburg Pike between Spring Hill Rd. & Tyco Blvd. Suitland Suitland Pkwy. west of Silver Hill Rd. Takoma Cedar St. at Carroll Ave. Tenleytown-AU East side of Wisconsin Ave. NW, north of Albemarle St. Twinbrook Halpine Rd. & Twinbrook Pkwy. Tysons Corner Chain Bridge Rd. & Tysons Blvd. U Street SE corner of 13th & U Sts. NW Union Station Entrance to Amtrak, east side of First St. NE Van Dorn St S. Van Dorn St. & Eisenhower Ave. Van Ness-UDC West side of Connecticut Ave., south of Veazey St. NW Vienna Median of I-66 at Leesburg Pk. Virginia Sq-GMU SW corner of Fairfax Dr. & N. Monroe St. Materfront M St. SW at 4th St. West Falls Church Median of I-66 at Leesburg Pk. West Hyattsville West side of Ager Rd., north of Queens Chapel Rd. Georgia Ave. at Reedie Dr. White Flint East side of Rockville Pk. at Marinelli Rd. Wiehle-Reston East Route 267 & Wiehle Ave.	Silver Spring	South side of Colesville Rd. between East-West Hwy. & Second Ave.
Stadium-Armory East side of 19th St. SE between C & Burke Sts. Spring Hill Leesburg Pike between Spring Hill Rd. & Tyco Blvd. Suitland Suitland Pkwy. west of Silver Hill Rd. Takoma Cedar St. at Carroll Ave. Tenleytown-AU East side of Wisconsin Ave. NW, north of Albemarle St. Twinbrook Halpine Rd. & Twinbrook Pkwy. Tysons Corner Chain Bridge Rd. & Tysons Blvd. U Street SE corner of 13th & U Sts. NW Union Station Entrance to Amtrak, east side of First St. NE Van Dorn St S. Van Dorn St. & Eisenhower Ave. Van Ness-UDC West side of Connecticut Ave., south of Veazey St. NW Vienna Median of I-66 at Leesburg Pk. Virginia Sq-GMU SW corner of Fairfax Dr. & N. Monroe St. Waterfront M St. SW at 4th St. West Falls Church Median of I-66 at Leesburg Pk. West Hyattsville West side of Ager Rd., north of Queens Chapel Rd. Wheaton Georgia Ave. at Reedie Dr. White Flint East side of Rockville Pk. at Marinelli Rd. Wiehle-Reston East Route 267 & Wiehle Ave.	Smithsonian	NW corner of 12th St. & Independence Ave. NW
Spring Hill Leesburg Pike between Spring Hill Rd. & Tyco Blvd. Suitland Suitland Pkwy. west of Silver Hill Rd. Takoma Cedar St. at Carroll Ave. Tenleytown-AU East side of Wisconsin Ave. NW, north of Albemarle St. Twinbrook Tysons Corner Chain Bridge Rd. & Tysons Blvd. U Street SE corner of 13th & U Sts. NW Union Station Entrance to Amtrak, east side of First St. NE Van Dorn St S. Van Dorn St. & Eisenhower Ave. Vest side of Connecticut Ave., south of Veazey St. NW Vienna Median of I-66 at Leesburg Pk. Virginia Sq-GMU SW corner of Fairfax Dr. & N. Monroe St. Waterfront M St. SW at 4th St. West Falls Church Median of I-66 at Leesburg Pk. West Side of Ager Rd., north of Queens Chapel Rd. Wheaton Georgia Ave. at Reedie Dr. East side of Rockville Pk. at Marinelli Rd. White Flint East side of Rockville Pk. at Marinelli Rd.	Southern Ave	Southern Ave., southwest of 23rd Pkwy.
Suitland Suitland Pkwy. west of Silver Hill Rd. Takoma Cedar St. at Carroll Ave. Tenleytown-AU East side of Wisconsin Ave. NW, north of Albemarle St. Twinbrook Halpine Rd. & Twinbrook Pkwy. Tysons Corner Chain Bridge Rd. & Tysons Blvd. U Street SE corner of 13th & U Sts. NW Union Station Entrance to Amtrak, east side of First St. NE Van Dorn St S. Van Dorn St. & Eisenhower Ave. Van Ness-UDC West side of Connecticut Ave., south of Veazey St. NW Vienna Median of I-66 at Leesburg Pk. Virginia Sq-GMU SW corner of Fairfax Dr. & N. Monroe St. Waterfront M St. SW at 4th St. West Falls Church Median of I-66 at Leesburg Pk. West Hyattsville West side of Ager Rd., north of Queens Chapel Rd. Wheaton Georgia Ave. at Reedie Dr. East side of Rockville Pk. at Marinelli Rd. Wiehle-Reston East Route 267 & Wiehle Ave.	Stadium-Armory	East side of 19th St. SE between C & Burke Sts.
Takoma Cedar St. at Carroll Ave. Tenleytown-AU East side of Wisconsin Ave. NW, north of Albemarle St. Twinbrook Halpine Rd. & Twinbrook Pkwy. Tysons Corner Chain Bridge Rd. & Tysons Blvd. U Street SE corner of 13th & U Sts. NW Union Station Entrance to Amtrak, east side of First St. NE Van Dorn St S. Van Dorn St. & Eisenhower Ave. Van Ness-UDC West side of Connecticut Ave., south of Veazey St. NW Vienna Median of I-66 at Leesburg Pk. Virginia Sq-GMU SW corner of Fairfax Dr. & N. Monroe St. Waterfront M St. SW at 4th St. West Falls Church Median of I-66 at Leesburg Pk. West Hyattsville West side of Ager Rd., north of Queens Chapel Rd. Wheaton Georgia Ave. at Reedie Dr. East side of Rockville Pk. at Marinelli Rd. Wiehle-Reston East Route 267 & Wiehle Ave.	Spring Hill	Leesburg Pike between Spring Hill Rd. & Tyco Blvd.
Tenleytown-AU East side of Wisconsin Ave. NW, north of Albemarle St. Twinbrook Halpine Rd. & Twinbrook Pkwy. Tysons Corner Chain Bridge Rd. & Tysons Blvd. U Street SE corner of 13th & U Sts. NW Union Station Entrance to Amtrak, east side of First. St. NE Van Dorn St S. Van Dorn St. & Eisenhower Ave. Van Ness-UDC West side of Connecticut Ave., south of Veazey St. NW Vienna Median of I-66 at Leesburg Pk. Virginia Sq-GMU SW corner of Fairfax Dr. & N. Monroe St. Waterfront M St. SW at 4th St. West Falls Church Median of I-66 at Leesburg Pk. West Falls Church Median of I-66 at Leesburg Pk. West Hyattsville West side of Ager Rd., north of Queens Chapel Rd. Wheaton Georgia Ave. at Reedie Dr. East side of Rockville Pk. at Marinelli Rd. Wiehle-Reston East Route 267 & Wiehle Ave.	Suitland	Suitland Pkwy. west of Silver Hill Rd.
Albemarle St. Twinbrook Halpine Rd. & Twinbrook Pkwy. Tysons Corner Chain Bridge Rd. & Tysons Blvd. U Street U Street U Street Union Station Entrance to Amtrak, east side of First St. NE Van Dorn St S. Van Dorn St. & Eisenhower Ave. Van Ness-UDC West side of Connecticut Ave., south of Veazey St. NW Vienna Median of I-66 at Leesburg Pk. Virginia Sq-GMU SW corner of Fairfax Dr. & N. Monroe St. Waterfront M St. SW at 4th St. West Falls Church Median of I-66 at Leesburg Pk. West Hyattsville West side of Ager Rd., north of Queens Chapel Rd. Wheaton Georgia Ave. at Reedie Dr. White Flint East side of Rockville Pk. at Marinelli Rd. Wiehle-Reston East Route 267 & Wiehle Ave.	Takoma	Cedar St. at Carroll Ave.
Tysons Corner Chain Bridge Rd. & Tysons Blvd. U Street SE corner of 13th & U Sts. NW Union Station Entrance to Amtrak, east side of First. St. NE Van Dorn St. & Eisenhower Ave. Van Ness-UDC West side of Connecticut Ave., south of Veazey St. NW Vienna Median of I-66 at Leesburg Pk. Virginia Sq-GMU SW corner of Fairfax Dr. & N. Monroe St. Waterfront M St. SW at 4th St. West Falls Church Median of I-66 at Leesburg Pk. West Hyattsville West side of Ager Rd., north of Queens Chapel Rd. Wheaton Georgia Ave. at Reedie Dr. White Flint East side of Rockville Pk. at Marinelli Rd. Wiehle-Reston East Route 267 & Wiehle Ave.	Tenleytown-AU	
U Street SE corner of 13th & U Sts. NW Union Station Entrance to Amtrak, east side of First St. NE S. Van Dorn St. & Eisenhower Ave. Van Ness-UDC West side of Connecticut Ave., south of Veazey St. NW Vienna Median of I-66 at Leesburg Pk. Virginia Sq-GMU SW corner of Fairfax Dr. & N. Monroe St. Waterfront M St. SW at 4th St. West Falls Church Median of I-66 at Leesburg Pk. West Hyattsville West side of Ager Rd., north of Queens Chapel Rd. Wheaton Georgia Ave. at Reedie Dr. White Flint East side of Rockville Pk. at Marinelli Rd. Wiehle-Reston East Route 267 & Wiehle Ave.	Twinbrook	Halpine Rd. & Twinbrook Pkwy.
Union Station Entrance to Amtrak, east side of First St. NE Van Dorn St S. Van Dorn St. & Eisenhower Ave. Van Ness-UDC West side of Connecticut Ave., south of Veazey St. NW Vienna Median of I-66 at Leesburg Pk. Virginia Sq-GMU SW corner of Fairfax Dr. & N. Monroe St. Waterfront M St. SW at 4th St. West Falls Church Median of I-66 at Leesburg Pk. West Falls Church Median of I-66 at Leesburg Pk. West Hyattsville West side of Ager Rd., north of Queens Chapel Rd. Wheaton Georgia Ave. at Reedie Dr. White Flint East side of Rockville Pk. at Marinelli Rd. Wiehle-Reston East Route 267 & Wiehle Ave.	Tysons Corner	Chain Bridge Rd. & Tysons Blvd.
Van Dorn St S. Van Dorn St. & Eisenhower Ave. Van Ness-UDC West side of Connecticut Ave., south of Veazey St. NW Vienna Median of I-66 at Leesburg Pk. Virginia Sq-GMU SW corner of Fairfax Dr. & N. Monroe St. Waterfront M St. SW at 4th St. West Falls Church Median of I-66 at Leesburg Pk. West Hyattsville West side of Ager Rd., north of Queens Chapel Rd. Wheaton Georgia Ave. at Reedie Dr. White Flint East side of Rockville Pk. at Marinelli Rd. Wiehle-Reston East Route 267 & Wiehle Ave.	U Street	SE corner of 13th & U Sts. NW
Van Ness-UDC West side of Connecticut Ave., south of Veazey St. NW Vienna Median of I-66 at Leesburg Pk. SW corner of Fairfax Dr. & N. Monroe St. Waterfront M St. SW at 4th St. West Falls Church Median of I-66 at Leesburg Pk. West Hyattsville West side of Ager Rd., north of Queens Chapel Rd. Wheaton Georgia Ave. at Reedie Dr. White Flint East side of Rockville Pk. at Marinelli Rd. Wiehle-Reston East Route 267 & Wiehle Ave.	Union Station	Entrance to Amtrak, east side of First St. NE
Veazey St. NW Vienna Median of I-66 at Leesburg Pk. Virginia Sq-GMU SW corner of Fairfax Dr. & N. Monroe St. Waterfront M St. SW at 4th St. West Falls Church Median of I-66 at Leesburg Pk. West Hyattsville West side of Ager Rd., north of Queens Chapel Rd. Wheaton Georgia Ave. at Reedie Dr. White Flint East side of Rockville Pk. at Marinelli Rd. Wiehle-Reston East Route 267 & Wiehle Ave.	Van Dorn St	S. Van Dorn St. & Eisenhower Ave.
Virginia Sq-GMU SW corner of Fairfax Dr. & N. Monroe St. Waterfront M St. SW at 4th St. West Falls Church Median of I-66 at Leesburg Pk. West Hyattsville West side of Ager Rd., north of Queens Chapel Rd. Wheaton Georgia Ave. at Reedie Dr. White Flint East side of Rockville Pk. at Marinelli Rd. Wiehle-Reston East Route 267 & Wiehle Ave.	Van Ness-UDC	
Waterfront M St. SW at 4th St. West Falls Church Median of I-66 at Leesburg Pk. West Hyattsville West side of Ager Rd., north of Queens Chapel Rd. Wheaton Georgia Ave. at Reedie Dr. White Flint East side of Rockville Pk. at Marinelli Rd. Wiehle-Reston East Route 267 & Wiehle Ave.	Vienna	Median of I-66 at Leesburg Pk.
West Falls Church Median of I-66 at Leesburg Pk. West Hyattsville West side of Ager Rd., north of Queens Chapel Rd. Wheaton Georgia Ave. at Reedie Dr. White Flint East side of Rockville Pk. at Marinelli Rd. Wiehle-Reston East Route 267 & Wiehle Ave.	Virginia Sq-GMU	SW corner of Fairfax Dr. & N. Monroe St.
West Hyattsville West side of Ager Rd., north of Queens Chapel Rd. Wheaton Georgia Ave. at Reedie Dr. White Flint East side of Rockville Pk. at Marinelli Rd. Wiehle-Reston East Route 267 & Wiehle Ave.	Waterfront	M St. SW at 4th St.
Wheaton Georgia Ave. at Reedie Dr. White Flint East side of Rockville Pk. at Marinelli Rd. Wiehle-Reston East Route 267 & Wiehle Ave.	West Falls Church	Median of I-66 at Leesburg Pk.
White Flint East side of Rockville Pk. at Marinelli Rd. Wiehle-Reston East Route 267 & Wiehle Ave.	West Hyattsville	West side of Ager Rd., north of Queens Chapel Rd.
Wiehle-Reston East Route 267 & Wiehle Ave.	Wheaton	Georgia Ave. at Reedie Dr.
	White Flint	East side of Rockville Pk. at Marinelli Rd.
Woodley Park SW corner of Connecticut Ave. & Woodley Rd.	Wiehle-Reston East	Route 267 & Wiehle Ave.
•	Woodley Park	SW corner of Connecticut Ave. & Woodley Rd.